

Ministry of Hotels and Tourism Directorate of Hotels and Tourism Hpa-an office



Hpa-an, Kay

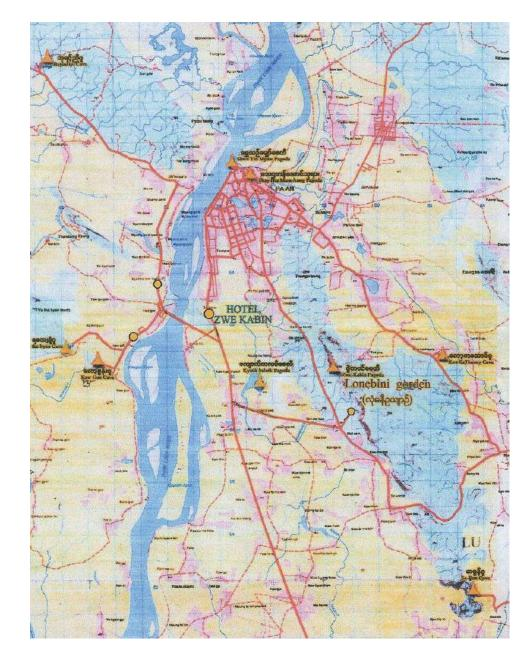




Map of Kayin State

- ➤ 30382 sq km
- > (1.57)million Population
- Buddhist Majority
- \succ (50) meter above sea level
- Tropical monsoon climate
- ➢ Karen, Myanmar, Mon, Paos
- Licensed (23) Hotels, over (800) rooms
- ➤ (11)Hotels, (540)rooms Under construction
- ➤ (12) Travel Agencies
- (7) Bed and Breakfast Service in Than
 Daung Gyi

> Map of Hpa-an



Brief of Hpa-an

- ➤ (280)km South to Yangon, (160)km East to Thailand Border
- \succ (421525) population
- ➤ (50)meter above sea level
- \succ Extablished (1907) with (200) house
- Limestone Caves
- Licensed (18) Hotels, over (600) rooms
- ≻ (8)Hotels, (300)rooms Under construction
- ➤ (4) Travel Agencies
- ➢ Over (20)Restaurants for Tourists

Licensed Hotels, Guest House, Bed and Breakfast Service (B & B) and Travel Agencies

	Repair	Hotel		Guest H	louses	Total		
Sr.		Qty:	Room	Qty:	Room	Qty:	Room	
1	Hpa-an	11	439	7	177	18	616	
2	Myawaddy	5	225	-	-	5	225	
	Total	14	439	7	177	23	841	
	(B & B)							
3	Than Daung Gyi	-	-	7	38	7	38	
4	(5)Travel Agencies at Hpa-an							
5	(8) Travel Agencies at Myawaddy							

Yearly Tourists Arrivals to Kayin State

	Region	Local		Tourist		Categories	
Sr.		2015	2016	2015	2016	2015	2016
1	Hpa-an	22,650	33,962	14371	26040		
2	Myawaddy	821,140	740,725	75166	133617	Visa(13436) Day Return(61730) Caravan (84) Caravan Traveller(1094)	Visa(37871)Day Return(95746)Caravan (104)CaravanTraveller(1012)
3	Than Daug Gyi	208	1259	45	92		
	Total	843,998	775,946	89,582	159,749		

Yearly Tourists Arrivals to Kayin State

Sr.	Region	Local		Tourist		Categories	
		2016 Sept;	2017 Sept;	2016 Sept;	2017 Sept;	2016 Sept;	2017 Sept;
1	Hpa-an	23221	31300	17439	19767		
2	Myawaddy	567325	425949	99349	151424	Visa(27584) Day Return(71765) Caravan (65) Caravan Traveller(520)	Visa(27490) Day Return(12934) Caravan (58) Caravan Traveller(471)
3	Than Daug Gyi	570	1837	44	90		
	Total	591116	459086	116832	171281		

> Nationality arrivals to Kayin State

Sr.	Nation	2016	Up to 2017 September	Remark
1	American	1642	1128	
2	Argentina	14	12	
3	Austira	1052	424	
4	Australia	9	225	
5	Bangladesh	47	4	
6	Belgium	783	792	
7	Bolivia	-	1	
8	Bosnia	1	-	
9	Brazil	7	9	
10	Bulgaria	-	1	
11	Canada	733	639	
12	Chile	9	3	
13	China	9	1508	
14	Colombia	1279	4	
15	Cambodia	6	10	
16	Czech	36	111	
17	Denmark	182	253	
18	England	1550	1213	
19	Ethiopia	-	1	
20	Finland	49	9	
21	France	6670	5209	
22	Germany	2081	1633	
23	Greece	6	1	
24	Hongkong	157	22	
25	Hungary	2	13	
26	India	193	223	

> Nationality arrivals to Kayin State

Sr.	Nation	2016	Up to 2017 September	Remark
27	Indonesia	57	3	
28	Ireland	103	55	
29	Israel	334	608	
30	Italy	599	464	
31	Japan	701	635	
32	Kazakhstan	-	1	
33	Kenya	3	-	
34	Korea	358	241	
35	Laos	2	1	
36	Luxembourg	2	18	
37	Malaysia	94	38	
38	Maltel	-	4	
39	Mexico	14	3	
40	Mongolia	-	2	
41	Morocco	-	2	
42	Neltherland	1878	1323	
43	Nepal	11	7	
	Newzealand	217	152	
45	Norway	102	43	
46	Pakistan	5	8	
47	Peru	16	-	
48	Philipine	360	57	
	Poland	58	35	
	Portugal	50	31	
51	Romania	6	4	

> Nationality arrivals to Kayin State

Sr.	Nation	2016	Up to 2017 September	Remark
52	Russia	126	43	
53	Singapore	109	74	
54	Slovenia	1	6	
55	South America	1	-	
56	South Africa	19	12	
57	Spain	787	813	
58	Sri Lanka	2	4	
59	Sweden	49	41	
60	Switzerland	1370	815	
61	Taiwan	19	10	
62	Thailand	1158	498	
63	Tunisia	-	4	
64	Turkey	33	-	
65	U.A.E	12	-	
66	Ukarine	1	-	
67	Venezuela	1	-	
68	Vietnam	17	30	
69	Zambabwe	-	8	
70	Others	848	228	
	Hpa-an	26040	19767	
	Myawaddy	133617	151424	
	Than Daung Gyi	92	90	
	Kayin State	159749	171281	

Zwe Kabin Mount



- > (10)km South of Hpa-an
- \succ (2372)feet high
- \succ (3)hours to top
- Enshrined with Buddha' hair
- Festival on Taboung full moon day



Pagodas in Down Town

- Shwe Yin Mway






- Phaya Gyi





Beautiful lake backing with Mt. Zwekabin in Down town





Sa-Dan Cave



- ➤ (32)km South of Hpa-an
- \succ (107)meters in length
- ▶ (40) meters in width, (30) feet high
- Two sided mouth
- Sadan lake near cave
- Stalactites, stalagmites, terracotta votive tablets.
- Some stones look like the head, nose and body of an elephant.
- Festival on the last day of water festival
- \succ (7) species, over (50000)bats



Kaw Goon Cave



- > AD 13th Century
- Limestone, Sand Stone Buddhist Statues with mural printing, ink inscriptions, stone inscriptions, old Mon inscriptions.
- Terracotta Votive tablets
- > 19th century Travelogue records



Bayint Nyi Cave



- ➢ (20)km of Hpa-an
- Twenty eight Buddha images
- Brick ladder to go up the cave
- > A furlong in length
- Natural Hot spring
- Ancient finger marked bricks
- Buddhist cultural Heritages
- ➤ (4) Species, (2000)bats
- ▶ (9) Invertebrate




Ya-Thae-Pyan Cave



- ➤ (15)km of Hpa-an
- \succ (150)feet height
- \succ Two sided mouths
- Bagan, Innwa, Taungoo, Konbaung periods handiworks Buddha statues
- Day stone plaster wood with different styles and sizes of Buddha statues.
- As the evidence of flowishung Buddhist since (1500)years ago



Kyau-Ka-Lap



- ➢ (4)km away of down town
- ➢ Water surrounding
- Feed Vegetarian to traveller drily



Kaw-Ka-Thaung Cave



- \blacktriangleright (7)miles south to down town
- ➤ (100)ft wide, (100)ft long, (10)ft high
- Twenty Eight Buddha images both side
- Semicircle, one side mouth
- Stalactites, stalagmites
- Terracotta votive tablets
- Festival on Myanmar New Year Day(1,2)



Lynn-Noe Cave (Bat Cave)



- > At the bank of Thanlwin river, near bridge
- \blacktriangleright (4)species, over (500,00) bats
- Tourists watch its flying out of cave at 18:15
 PM punctually



Other Limestone Cave

Kywe-Min Cave

- ➤ (9) species
- ➢ Over (6000)bats
- The world most smallest bat found

Taung-Ka-Lay Cave


- ➤ Ka-Ma-Moung Village
- ➢ Over (500,000)bats
- \succ (2) species
- Guano Harvesting by village leaders

Local Traveller



Taung Wyne Mount

- ➤ (8)km of Hpa-an, Hpa-an Hlaing Bwe road
- ➤ (700)feet height, Taung-ka-lay Village
- ➢ Steel ladder at top
- Scenic View



Lun Nya

- ➤ (25)km, Hpa-an Myawaddy road
- Near Lun Nya Pagoda
- ➤ (200)meters long, (3)feet wide concrete bridge
- Enjoy paddy fields, Lun Nya Mount, Surrounding natural beauty

Kyone-Htaw Waterfall, Myaing Gyi Ngu, Hlaing Bwe



- ➤ (89)km East of Hpa-an
- ➤ (28)km West of Thailand
- Locally, Automony
- \succ (150x75)meter wide
- Vegetarian Region





Pray-Kyay-To Waterfall



- Hlaing-Bwe, Shan-Ywa Thit Village
- (80)km of Hpa-an, (40)km tar road,(40)km will be finished in 2018
- \succ (10)steps, the higher the prettier



Popular Festivals in Kayin State

- ≻ Kayin State Day, November 7th
- ≻ Tie thread festival, Wa-khaung, July
- Zwekabin Mount festival, Taboung Full moon day, March
- Bon-fire festival, Kyone-Done Taboetwe full moon Day, Februray
- Karen New Year Festival, Pyatho waxing day(1), Homage to Paddy Angel, New Rice Festival

Kayin State Day, November (7) annually



Tie thread festival, Wa-Khaung full

moon day, July



ZweKapin Mount Festival, Taboung Full moon Day, March



Kyain New Year Festival, Pyatho Waxing day(1), New Rice Festival, Homage to paddy Angel



Kayin State People Parliament



Hpa-an Airport



Museum





University of Hpa-an

University of Technology



University of Computer



Hpa-an Golf Club





Accommodation

> (18)Hotels, over (600) Rooms



Accommodation

> (18)Hotels, over (600) Rooms









Catering

> Over (20) Restaurants



Thai Village



Veranda










What to do



Mountaineering



Biking





Bed and Breakfast at Than Daung Gyi



Grace for Grace (B and B) Services



Home Sweet Home (B and B) Service



I Wish (B and B) Services




Khaing Villa (B and B) Services

Myawaddy Check Point Opened in 2013





Old Road






(5) Licensed Hotels, Over (200) Rooms
(8) Travel Agencies

Than Daung Gyi Views





- (7) Bed and Breakfast Service, (38)rooms
- Majority Christian





About Limestone Caves

> Threats

- (A) Human Travel, Religion, Sport, Business and Guano Harvest, Quarry, etc..
- (B) **Disaster** Flood, Fire

> Don'ts

- \rightarrow No candle, Joss stick
- → Shinning lights
- → Only pavement Concrete
- \rightarrow Expand, Punching
- \rightarrow Keep neat and tidy naturally, Education to travellers

> Do's

- \rightarrow Keep carrying arrivals
- \rightarrow Suitable light, ventilation
- \rightarrow Site map
- \rightarrow Signboard with at least (2) languages
- \rightarrow Indicate signs, images, symbols etc...
- → Classify public Access zone, Conservation Zone, Restricted Zone
- \rightarrow Supervise and maintain zonally.

Please Visit to **myanmartourism.org** on which you can easily get the facts of how to start your tourism business in Kyain State as well as Myanmar.

